

# Part 2 Jigsaw Data (KEY)

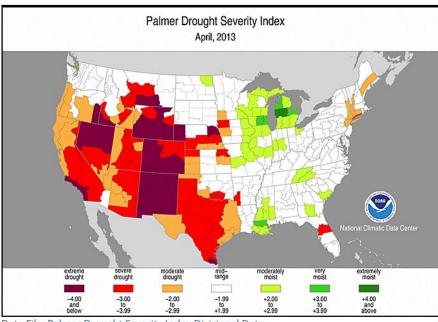






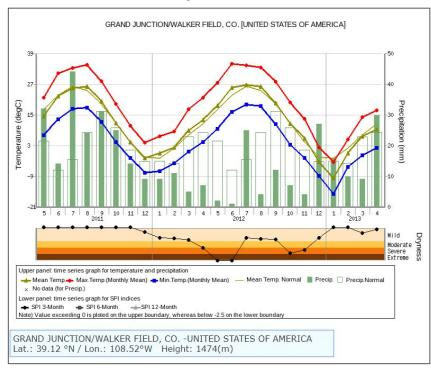
## **Group 1: Climatologists**

#### **Palmer Drought Severity Index**



Data File: Palmer Drought Severity Index Divisional Data

#### **Standardized Precipitation Index**



3 month SPI for April 2013 (2013-04): -0.11

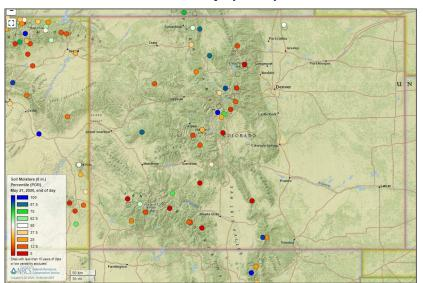






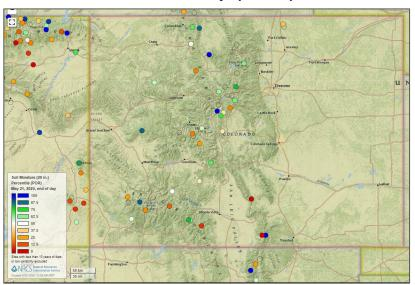
## **Group 2: Soil Scientists**

#### **USDA Soil Moisture Map (8 in.)**



8 in. Soil Moisture Percentile (POR) for Porphyry Creek: 44%

#### **USDA Soil Moisture Map (20 in.)**



20 in. Soil Moisture Percentile (POR) for Porphyry Creek: 67%

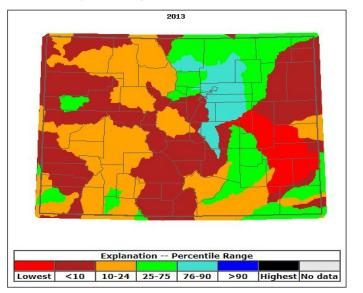




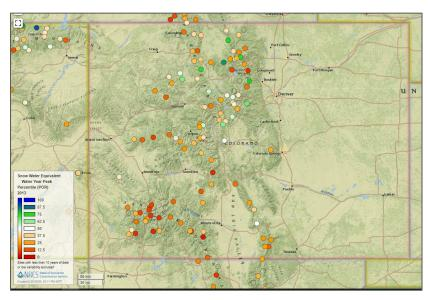


## **Group 3: Surface Water Hydrologists**

#### **USGS Hydrologic Unit Runoff Colorado**



#### **NRCS Peak SWE 2013**



Water Year Peak SWE (POR) for Butte: 24%

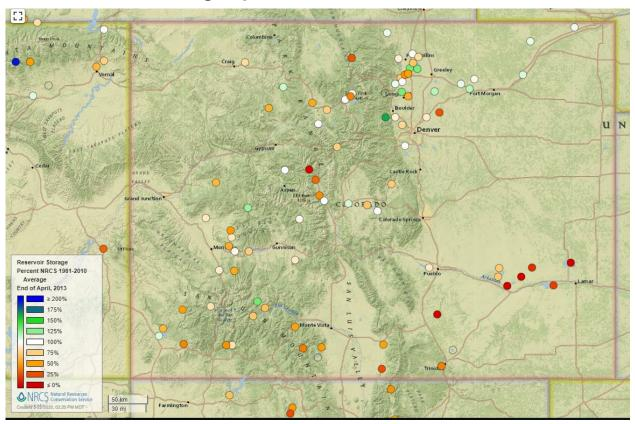






## **Group 3: Surface Water Hydrologists cont.**

#### **NRCS Reservoir Storage April 2013**



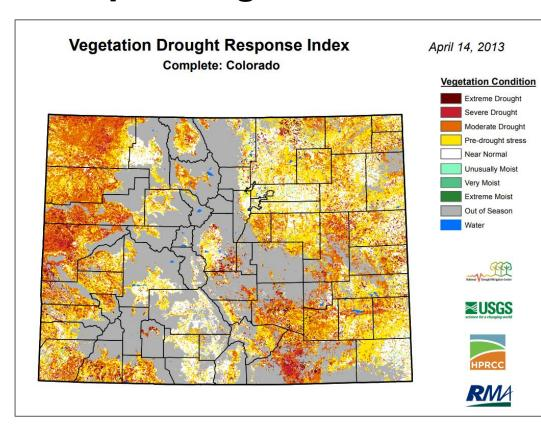
Reservoir Storage Percent NRCS 1981-2010 Average at Blue Mesa Reservoir: 74% Reservoir Storage Percent NRCS 1981-2010 Average at Taylor Park Reservoir: 97% Reservoir Storage Percent NRCS 1981-2010 Average at Vouga Reservoir: 89 %







### **Group 4: Irrigation District Managers**



# **Drought Impact Reporter April 2013 Impacts**

- Water, pasture affected by drought in Delta County, Colorado
- Livestock producers feeding hay as drought continues in Kiowa County, Colorado
- Drought conditions jeopardizing family ranch in Kiowa County, Colorado
- Drought a factor in shrinking glacier in Arapaho-Roosevelt National Forest in Colorado
- Fewer cattle grazing in Montezuma County, Colorado

#### **Gunnison County**

Drought-related USDA disaster dec





